

## Cook Shire's CHAS Journey

(So Far)

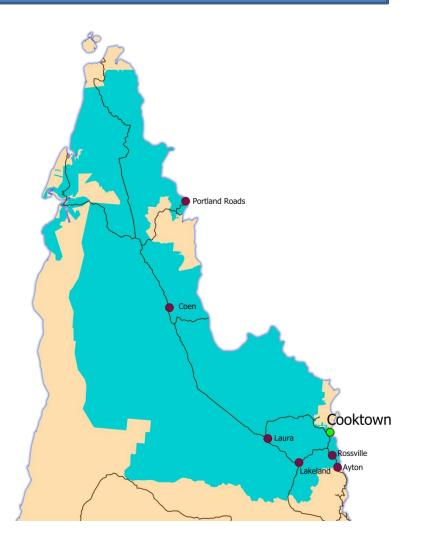


John Harrison Special Projects Officer (Planning) jharrison@cook.qld.gov.au



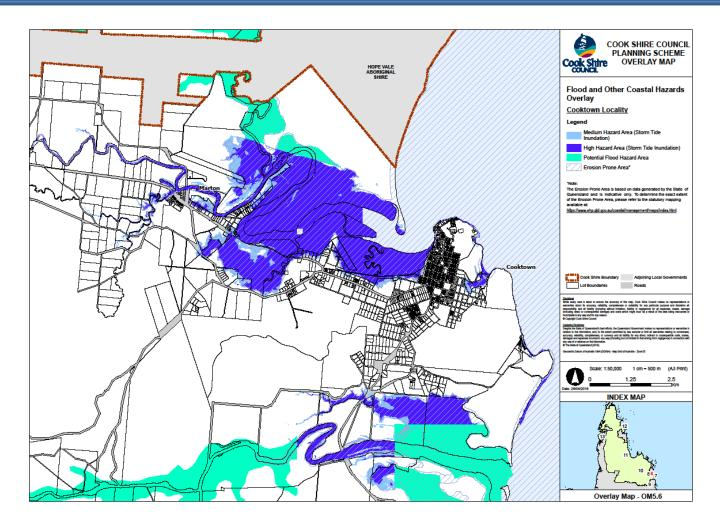
# Painting a Picture of Cook Shire

- Total area of approximately 100,000km<sup>2</sup>
- Shire population of 4,424 persons
- Cooktown Main population centre and administration hub
- Cooktown population 2,746 persons





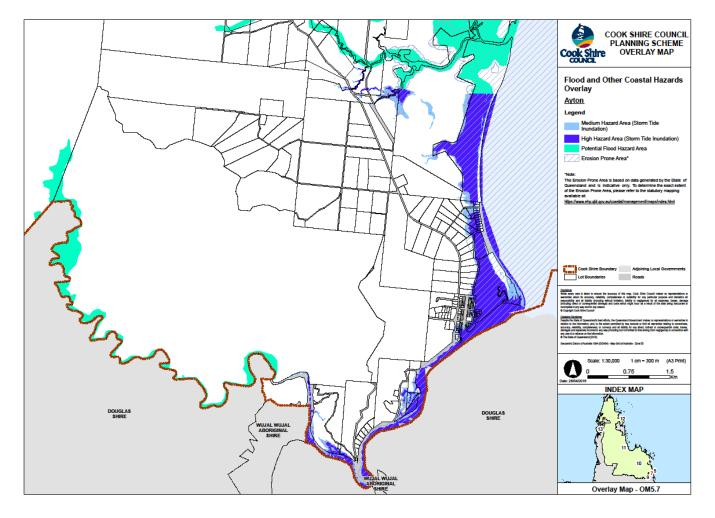
Flood and Other Coastal Hazards Overlay Mapping – Cook Shire Planning Scheme 2017 (Examples)



**Cooktown Locality** 



Flood and Other Coastal Hazards Overlay Mapping – Cook Shire Planning Scheme 2017 (Examples)



**Ayton Locality** 



- Coastal Areas
- Development Interface







**Erosion Mitigation** 



2012

2018

Cooktown Waterfront



**Erosion Mitigation** 



2012

2018

**Cooktown Waterfront** 



#### Council's CHAS Involvement to Date

- Consultants were engaged to prepare the QCoast<sub>2100</sub> application for Phases 1 & 2 and deliver the project
- As part of this process, an interdepartmental project team was established, including:
  - Assets Manager/Disaster Management Officer
  - Director Planning Environment and Community
  - Director Infrastructure Services
  - Senior Biosecurity Officer
  - Special Projects Officer (Planning) Project Manager





#### Council's CHAS Involvement to Date

- QCoast<sub>2100</sub> grant applications for Phases 1 and 2 were lodged March 2017, and approved April 2017
- Completion dates for Phases 1 & 2 were originally June 2017. This was extended to February 2018. The project was completed within this time frame. Post Completion Report lodged 5 March 2018
- A draft application for Phase 3-8 was submitted December 2017 (final application yet to be submitted to LGAQ).





#### Where to from here?

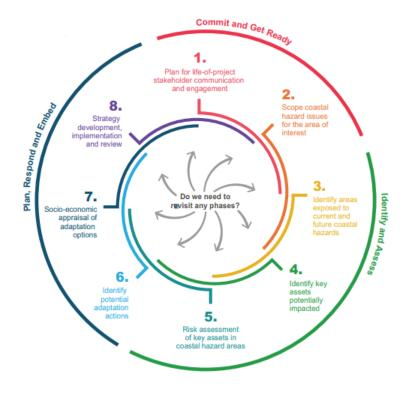


Image Source – QCoast<sub>2100</sub> Minimum Standards and Guidelines for Queensland Local Governments

- Complete negotiations concerning grant application for Phases 3-8
- Provide updated local erosion mapping for identified priority areas within Cook Shire
- Provide a high level of information, including mapping to landowners effected by coastal hazards within identified priority areas of Cook Shire
- To be updated as the CHAS process is progressed



### **Questions?**



John Harrison Special Projects Officer (Planning) jharrison@cook.qld.gov.au Photos by Michael Fallon Graduate Planning Officer mfallon@cook.qld.gov.au